

Archival Research

Investigations to be completed when researching or planning to mine in and around Old Workings - A Guide

Contents

- Abstract
- Introduction
- Preliminary Research
 - Website Research
 - Online Applications
- Research Procedure
- Summary
- Appendix A



Abstract

Following the Gretley disaster, which occurred in November 1996, the need for and value of the development of formal guidelines was evident from the recommendations of the inquiry held by Justice Staunton.

In line with recommendation 3 of Justice Staunton's findings a "Guide for Searching Coal Mine Records in the New South Wales Department of Mineral Resources", was developed by officers of the Department and was incorporated into the Gretley Information and Retraining Seminars held in November 1998.

Prior to Gretley, no actual guidelines, training or formal education through any mining curriculum existed within the coal mining industry for research into mine workings.

This Guide was developed to assist surveyors, managers and other persons who need to undertake a search of the Department's coal mining records.

The outline and content of this Guide has been reviewed on several occasions to take into account experience gained over the last decade. Changes to the methods of storage and cataloguing within Mineral Resources Branch is currently under review.



Introduction

- The Department of Industry and Investment's Mineral Resources Branch (MRB) through
 - files
 - index systems
 - registers
 - maps and plans
 provides a history of mining in New South Wales.
 In many instances this material is "primary source" information.
- Information relating to the extent, accuracy and history of coal mine workings may be researched through a range of material held at MRB. This research may be extended into other sources and areas.
- Additionally, the potential for the existence of mines other than coal, such as shale or metals, should be investigated.



Preliminary Research

- Continual updating of information and systems within the MRB has resulted in surveyors being able to conduct preliminary research via the website.
- This provides a good starting point prior to visiting the MRB.
- Preliminary research begins with the website utilising tools such as
 - Minview,
 - DIGS,
 - Tasmap and
 - the Library Catalogue.



Website Research

http://www.dpi.nsw.gov.au/





PRIMARY INDUSTRIES

Minerals and Petroleum



TOPICS

Safety

Environment

Geological Survey

Resources & investment

Titles

INDEX

ABCDEFGHIJKLMN OPORSTUVWXYZ

RESOURCES

Geoscience product catalogue

Online minerals applications

Drill core libraries & reference collections

Libraries

Historical resources

Publications

Legislation



Reforms to the mining regulatory framework

The proposed Mining Regulation 2010 and the proposed Exploration Code are now on exhibition.



Lightning Ridge

Information related to opal mining in the Lightning Ridge Mineral



Minerals & Petroleum Project Maps

Advanced Mineral Projects & Exploration Highlights in NSW, released August 2009



Low emissions coal technologies

Technologies designed to enhance the efficiency and reduce the environmental impacts of coal extraction, preparation and use



Reservoir prediction studies

The Sydney Basin and Darling Basin studies provide a better understanding of the storage potential for CO, in NSW.

ONLINE MINERALS APPLICATIONS



Minview - New version now available!

MinView allows users to interactively display and query geoscience and exploration tenement information for NSW



DIGS® is an interactive database for exploration and geoscience information.



EROL - Exploration-Environmental Reports Online Lodgement EROL is an extension to DIGS, which enables exploration title holders to lodge reports via the internet.



TAS Map

TAS Map permits the search, display and download of NSW titles maps and detailed information.

EVENTS

LATEST PUBLICATIONS

May 2010

Explanatory notes for the Koonenberry Belt geological maps (Bulletin 35)

Contribution of primary industries to the NSW economy (384 kb, PDF)

Jan 2010

Quarterly Notes 133 - Contrasting age and isotope characteristics of volcanic-hosted and skarn-type mineralisation near The Glen, Goulburn, in the Lachian Orogen, New South Wales

impacts of underground coal mining on natural features in the Southern Coalfield

Nov 2007

Wran Consultancy Project - Digging Deeper Final Report commissioned by the NSW Mine Safety Advisory Council

Sec 2007

Industrial mineral opportunities in New South Wales (Geology Bulletin 33)

NEWS RELEASES

08 Jun 2810

Funding Clean Coal projects [23.9] KB FOF

Seismic survey to seek clearer view beneath the earth's crust [32.3] KB PDF

20 May 2010

Public comment sought on changes to the regulation of Mining [38.2 KB POF]

04 May 2010

Landmark Coal Mine Safety Report released (27.6 KB PDF)

03 May 2010

Pilot program to change safety culture in new mining industry [34 5 KB PDF]

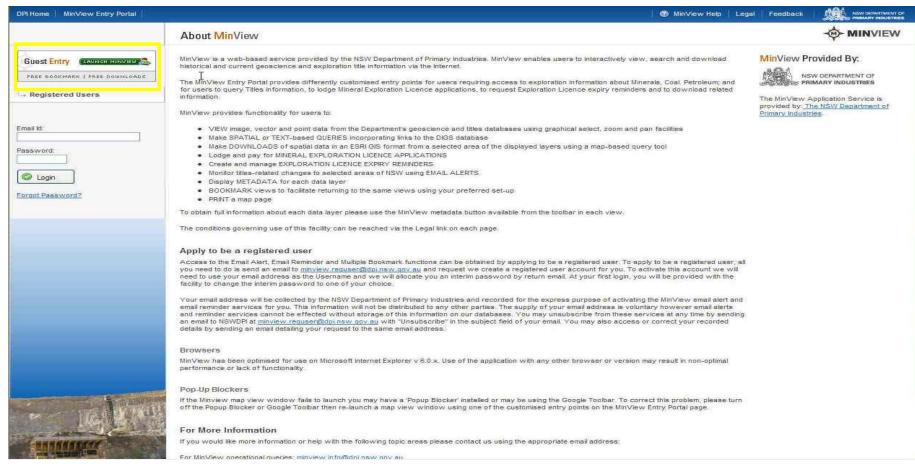


Online Applications - Minview



Minview - New version now available!

MinView allows users to interactively display and query geoscience and exploration tenement information for NSW





MINVIEW

Welcome

-- Logged In

Welcome Guest User.

Logaut

MinView Entry Portal



✓ I agree to the conditions of use for this site

Choose one of the following options to continue. You can further customize each option to display any of the available data layers. Your preferred display scheme can then be bookmarked for future use.

Titles Data:

View current titles, title applications and historical titles for minerals, petroleum and coal exploration,

Minerals Data:

View minerals titles, geology, origin of drill core held in our libraries, mineral drill hole locations and the location of significant metallic and industrial mineral

Coal:

View coal titles, geology, origin of coal drill core held in our libraries and coal borehole locations.

Petroleum:

View petroleum titles, geology, origin of petroleum drill core held in our libraries, petroleum borehole locations and the locations of gas sites around the state.

Links and Downloads:

Access useful links, including those for downloading external data

Select areas for submission of minerals Exploration Title Applications and complete using your credit card.

MinView Provided By:

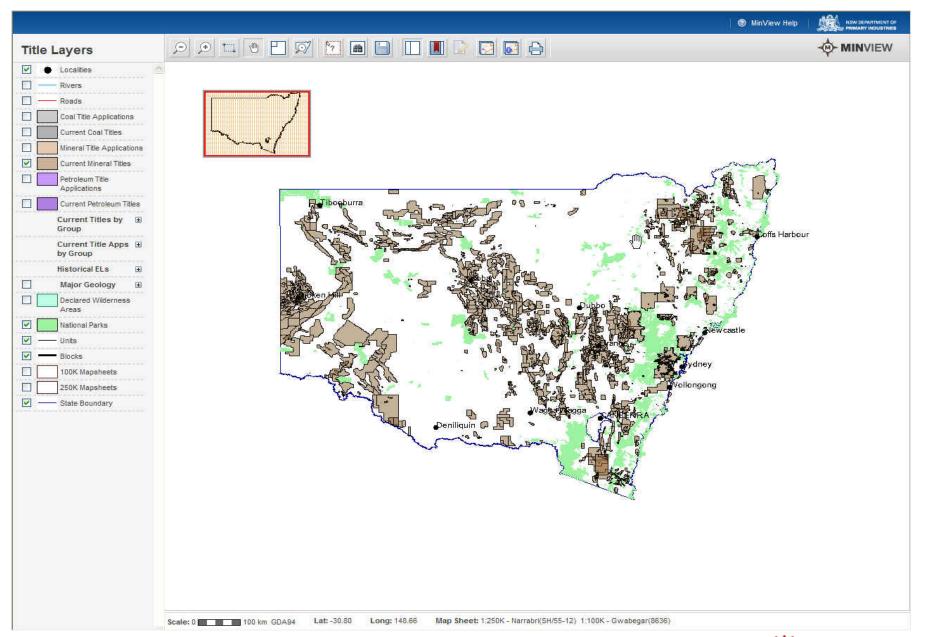


NSW DEPARTMENT OF PRIMARY INDUSTRIES

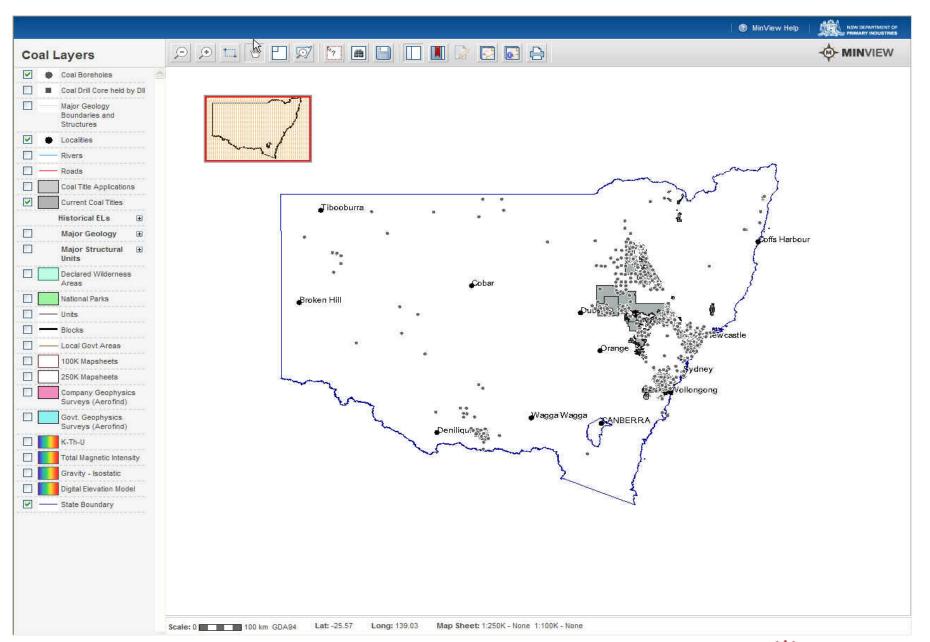
The MinView Application Service is provided by: The NSW Department of Primary Industries.














Online Applications - DIGS



DIGS

DIGS® is an interactive database for exploration and geoscience information.





DIGS Database



<u>DIGS</u> > F	Reports Search		
	Bonorte Coursh		

		Record Types to Search: ■ Minerals
Report Number:	m27001	I ☑Mineral Exploration Reports
Report Identification Number:	R14090600	I ✓ Mine Records
Confidentiality:	Open File	I ☑ Research Reports
Authors/Company Name:	de	I- ✓ Annual Report Compilations
Report Title:	Mining Lease 1518 Act 1992	
Report Description:		✓ Petroleum Exploration Reports
Subject Terms/Keywords:		✓ Titles I ✓ Record Tracing
Report Year:		I- ✓ Survey Plan
Tenement Name/Number:		I ✓ Working Plan
Map Sheet:		I ☑ Consolidated Lease
Location:	County Durham Parish Auckland	☑ Departmental Map Collection
Abstract:	nsfer CL357 (Act 1973) Plan of Portion ML9	I Cartographic Maps L □ Legitographic Maps
Document Filter:		I - ☑ Heritage Maps ☑ Departmental Publications ☑ Environmental Reports ☐ Bibliographic Retrieval System
	Results per page 50 v	



Created on Tuesday 15th June 2010 at 9:09:28 EST © 2010 NSW Department of Primary Industries: Mineral Resources



Disclaimer | Privacy | Copyright



DIGS Database



DIGS > Reports Search > Search Results

Reports Search Results

Found 1 report that matches your criteria, of which 1 is an open report, and 0 are confidential reports, from 129011 reports in database. Showing reports 1 to 1

Your search has matched 1 Open File (viewable) report(s), and 0 Confidential reports.

4

This result set contains:

1 viewable report(s), of type:

Mineral Exploration Reports Open File

Mine Records Open File Research Reports Open File

Annual Report Compilations Open File

Coal Exploration Reports Open File

Petroleum Exploration Reports Open File

Record Tracing Open File Survey Plan Open File

Working Plan Open File

Consolidated Lease Open File

Cartographic Maps Open File

Heritage Maps Open File Departmental Publications Open File

Environmental Reports Open File

Page: 1

1.M27001 (R14090600)

Report Title	Mining Lease 1518 (Act 1992)	
Report Year	N/A	
Authors/Compa Name	^{NY} Camberwel Coal PTY Limited	
Collation	1 sheet	

Page: 1





DIGS Database



Home

DIGS > Reports Search > Search Results > Report Summary and Document List

Report Summary and Documer	nt List for M27001	Help
RIN:- R14090600	REPORT/DOCUMENT:- M27001 DOCUMENTS	FOUND: 1
Report/Document Number:	M27001 (Documents attached to this report are listed below).	
Record Type:	Survey Plan	
Report Identification Number:	R14090600	
Confidentiality:	Open File Accession Date: 29-OCT-08	
Authors/Company Name:	Camberwel Coal PTY Limited	
Report Title:	Mining Lease 1518 Act 1992	
Collation:	1 sheet	
Report Year:	N/A	
Subject Terms/Keywords:	Mapping, Mine	
Tenement Name/Number:	ML1518 Act 1992	
Map Sheet:	#25=9133-3-S	
Location:	County Durham Parish Auckland	
Abstract:	Mining Lease 1518 (Act 1992) Part Transfer CL357 (Act 1973) Plan of Portion ML9	

Select	Document Description	Code	Pages	Size	Colour	Format	File Size	Preview
₩	Mining Lease 1518 (Act 1992) Sheet 1 of 1 Scale 1 8000	PLN	1	A1	COL	JPEG	818 k	View
ļ	Total:		4				818 k	

Unselect All

Request Documents



RIN: R14090600 REPORT/DOCUMENT - M27001

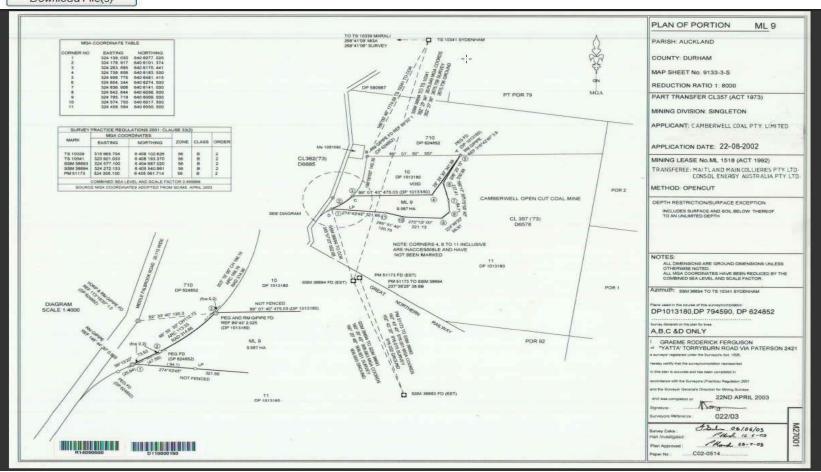
You have selected the following documents, please select output format.

Output Original Format Format		Document Description	Pages	Total Size Preview		
PDF 💌	JPEG	Mining Lease 1518 (Act 1992) Sheet 1 of 1 Scale 1:8000	1	818 k <u>View</u>		
	Tota	ika	Ť	818 k		

Filename: M27001.R14090600

zip/ pdf

Download File(s)





Searching only with Location field e.g County and Parish



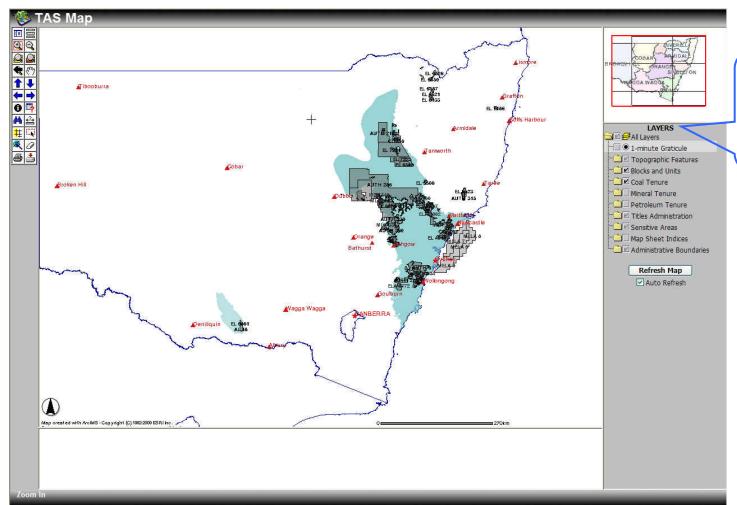


Online Applications - TASMap



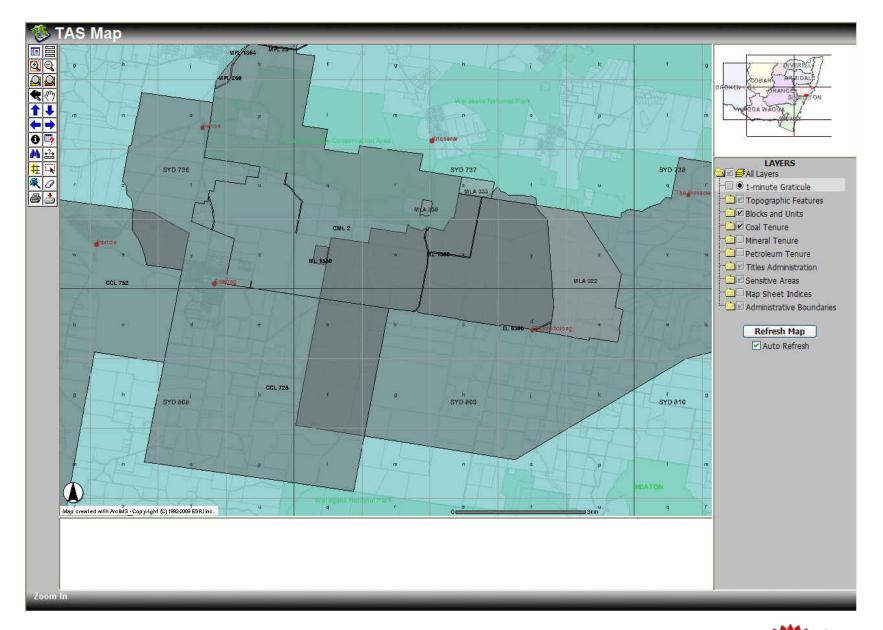
TAS Map

TAS Map permits the search, display and download of NSW titles maps and detailed information.



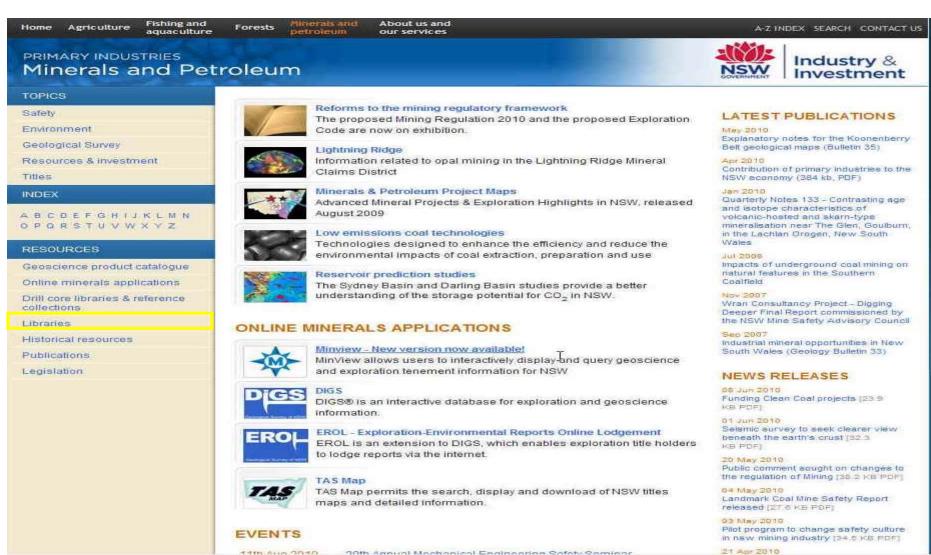
Turn on various layers showing current title and applications for coal, minerals and petroleum







Online Applications - Libraries





PRIMARY INDUSTRIES

About us and our services



A-Z INDEX SEARCH CONTACT US

Home » About us and our services » Our services

OUR SERVICES

Education and training

Business development services

Marketing services

Advisory & extension services

Regulatory services

Diagnostic and analytical services for agriculture

Timber Inspection Service

Research services

Drought assistance

Libraries

Collections

Forests NSW Nurseries

Bookshop

Community and heritage services

Libraries

Library Services within NSW DPI are delivered through a network of libraries located across the state. Our libraries exist primarily to support the Department's staff in the conduct of their official business.

Services available to members of the public

Members of the public are welcome to use NSW DPI libraries for reference use only. However, licensing arrangements do not allow public access to databases for which the libraries pay a subscription fee.

You can search the Department of Primary Industries library catalogus. Direct borrowing is not permitted. Please contact your public, university or corporate library to arrange an interlibrary loan for any items you wish to borrow. Fees and conditions may apply at these libraries.

Photocopying is available but a charge may apply.

For library support, students should contact their own school, university, institute or college library in the first instance.

Library visits are available by appointment only at the following times:

Monday - Friday from 9:00 am to 4:00 pm.

Please contact reception at the following centres to arrange an appointment. Staffed libraries are located at:

- Cronulla Fisheries Research Centre fisheries library
- Cumberland State Forests, West Pennant Hills forest library
- Elizabeth Macarthur Agricultural Institute agriculture library
- Orange Agricultural Institute agriculture library
- Mineral Resources Central Office, Maitland minerals library
- > Tamworth Agricultural Institute agriculture library
- > Tocal Agricultural Centre agriculture library
- Trangie Agricultural Research Centre agriculture library
- > Wagga Wagga Agricultural Institute agriculture library
- Wollongbar Agricultural Institute agriculture library

See also:





Research Procedures

Obtain Check Sheet for Mine Plan Research.

Coal

- Register for Collieries and Projects
- Colliery Card Index
- Colliery Workings, Holding and Title Maps
- Mine Record Tracing
- Additional Information

Metalliferous

- Title Maps
- Registers
- •Mine Working Plans
- Additional Information



Coal – Register for Collieries and Projects

- XL spreadsheet at MRB (not available online)
 Contains information from Colliery Names Index and various registers.
- Record Tracings (RTs) and Parish Maps are available as digital images.
- All registers containing Colliery Holding boundaries are being scanned and will be available as pdf documents.



Register for Collieries and Projects

Р			D	E	F	COI	LLE	RY	IND			<u> </u>	N	0	P	0	R
Grey Text are Project Names								S 180 S		NSW Departme							
Brown Text are List of the Plans of Abandoned M Orange text are Colliery Holdings not listed from		s Under Coal Mines Regulat	ion Act 1896.							Coal Resource	s Admin	stration Branch					
Green Text are plans located on shelf above Verti	olan Cabinets																
Black Text are Colliery Index																	
Colliery	Projects	Mine Name	Colliery Approval Date	Officer	County	Parish	Portio	RT	Mplans	Associated Files	Status	Abandoned	Plan Reviewed	Minerals worked & in the case of the name of seam	Seam	Remarks	History
Park View	3.10,000	anno riamo	osmony representations	o in o o i	county	1,000,000	ML 64				-					1,000,000	Newcastle Past, Reserve.
Parkville					Brisbane	Park	7				A						Prospecting operations only. Abandoned
Pearse & Co. No.3 Pit				No	orthumberland	Maitland	213	483									Maitland Res.
Peatties		_			on remain	11700114114	2.00										Changed to Hunter
Pelaw Main				No	orthumberland	Stanford	ML 17_	217	M19200	58/8248M 69-7998					Greta		For position of shafts & tunnels - M19200. Underseam RT 674. Now includes Stanford Main, Underseam - bottom split Homeville Seal see RT 674
Pelaw Main				N	orthumberland	Stanford	ML 17	674	M19200	58/8248M 69-7998					Homeville Bottom Split		For position of shafts & tunnels - M19200. Underseam RT 674: Now includes Stanford Main. Underseam - bottom split Homeville Sea see RT 674
Pelaw Main																	Showing workings of Pelaw Main Colliery Middle on shelf No 138
Pelaw Main No 2																	Tentative 6-12-05
Pelton				No	orthumberland	Pokolbin Aellalong	260 115	281		16.679BM 52-13232Ms 59-547Ms 65.5892Ms					Greta		RT787 - Open cut. Includes old Bellbird collier 6-9-1994. Merged with Ellalong Colliery to form Southland Colliery - approved 21-9-98. Now par of Austar Colliery effective 14th April 2005.



Colliery Card Index

- •The Colliery Card Index had been developed and maintained over a number of years, however is now basically redundant.
- •The index cards have been scanned and are available for research projects. The information on these cards has also been transferred to the Register for Colliery and Projects.
- The Colliery Card Index is useful as an historic research aid as it lists
 - •notifications of suspension of mining
 - •recommencement of operations
 - •discontinuance and
 - •abandonment for many, but not all, mines.



Colliery Card Index

DARFIRE				1	32719 1.4
PAPERS	MANAGER	UNDER MANAGER	ELECTRICIAN	APPOINTMENT	SUNDRIES
7.819	MR. N. SNI	EDDON AUTHO	RISED TO A	CT IN A TO	CHNICAL POSITION SUPERI
	TO THAT OF	THE MANAGE	OF DURHAM	NORTH OPEN	CUT WHILEVER THE OPEN C
i	IS BEING W	DERKED (AUTHER	RITY FROM CI	OM DATED S	OL-2-17). ALSO NOTED ON LIDDELL
10 E	MR.L. SIMPKIN			1 2 2 2 2 2 2 2 2 2 2 2 2 2 2 2 2 2 2 2	Appl. Manager
			1. H. PAY		Appt. Mine Elect. Engin
	S.B. MCKENSE			and in the second	lent - 14/29
		n- Appt. S.	periotent	at the	
1	n. Blackhom	7/	por mineral		-15/2/29
	S.B. McKensey			15/2/29	Appl. Colliery Manager Coal Production discontinued all DURHUM NORTH O/C From Wed, 3/10/7
wown a	reme change	ed from Lat	Brown & Ab	ermain S	echan collieries PL to
Coal	Allied Open	ections PIL a	s from	13/3/80	
. 1				1	
		"			
*	H. M.	•			
!	*01				

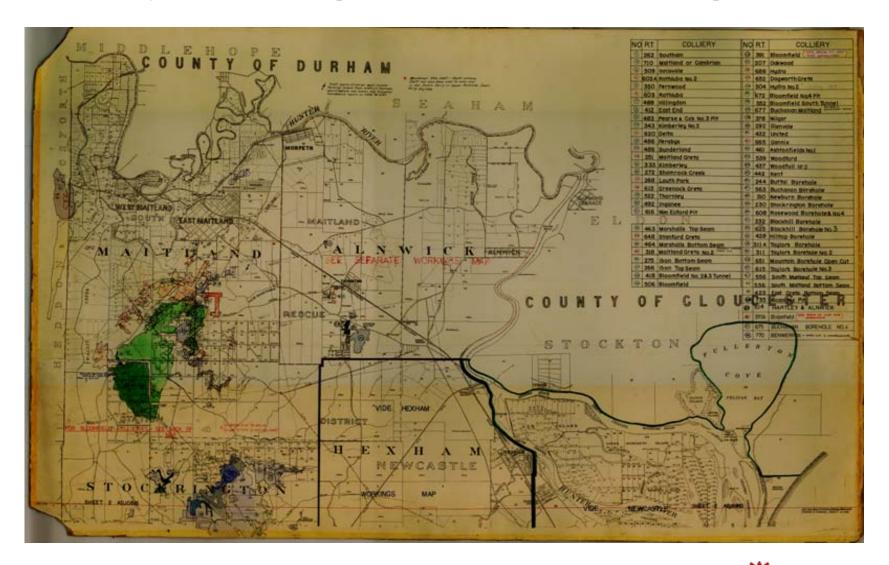


Colliery Workings, Holding and Title Maps

- District Workings Plans (DWPs) are compiled hard copy, small scale workings maps showing the approximate location of coal mine workings on a seam by seam basis, within a particular coal mining region relative to cadastral boundaries. Each plan contains an index listing the Colliery name, Mine Record Tracing number and the name of the seam worked.
- The extent of workings in each seam is shown by a distinctive colour.
- Parish Workings Plans (PWPs) cover mine working areas generally not included on the District Workings plans. Detail is similar to DWPs.
- DWPs and PWPs are not regularly updated but provide information to assist in identifying the RTs requiring further research and are now available as digital images.

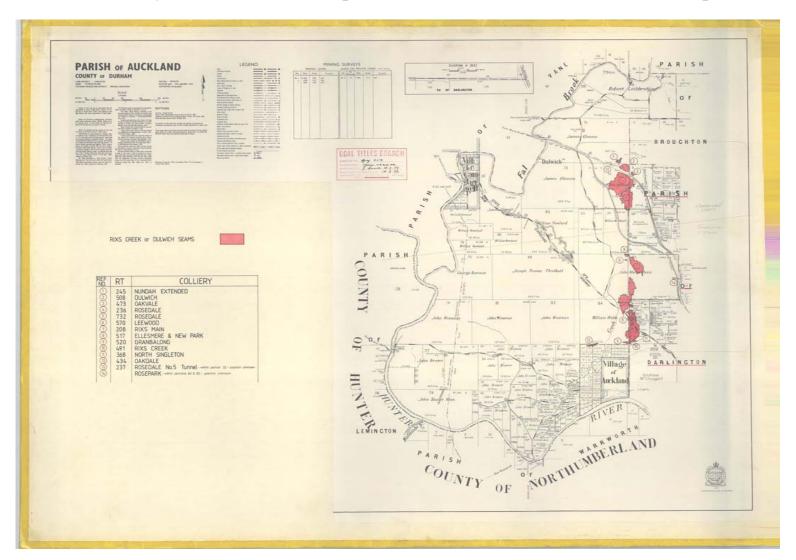


Colliery Workings, District Working Maps





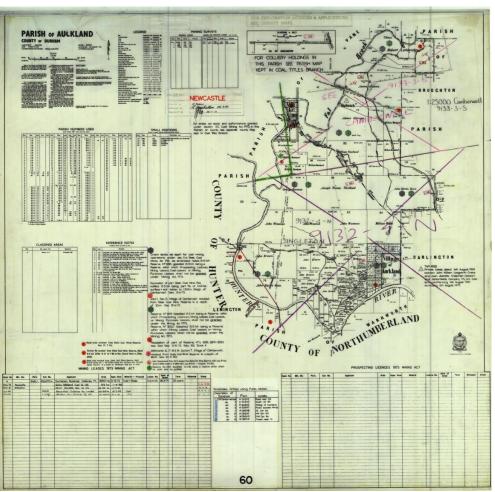
Colliery Workings, Parish Working Maps





Colliery Workings, Parish Title Maps








Colliery Holding and Discontinued Registers

- A colliery holding register is required to be maintained in accordance with Section 163 of the *Mining Act 1992*.
- These registers show details of
 - leasehold and freehold titles
 - barrier and pillar extraction approvals
 - Colliery Holding and miscellaneous file numbers relating to the history of the mine
 - the Mine Record Tracing number and
 - name of the operator of the mine.



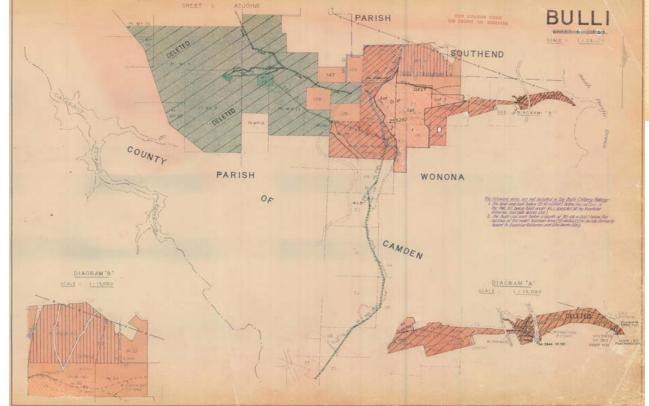
Colliery Holding Registers



Owner: - AUSTRALIAN IRON & STEEL PTY, LTD.

BHP STEEL (AIS) PTY. LTD.

RT 2 - Balgownie (41) seam - not being worked.



Colliery: BULLI

Parishes: WEDDERBURN, SOUTHEND

WALLANDOOLA, WONONA



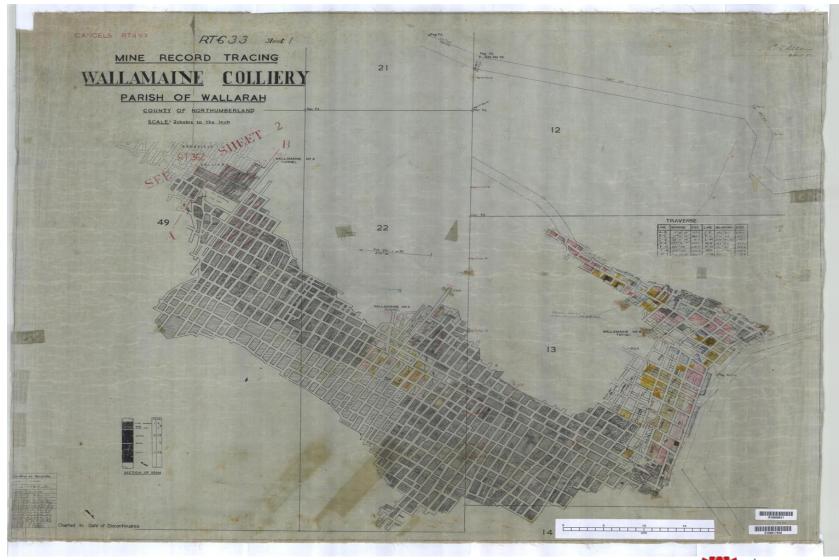
BULLI

Mine Record Tracings

- MRB holds Record Tracings for current, discontinued and abandoned collieries. Record Tracing sheets that may have been superseded by sheets charted at another scale or for other reasons may also be available.
- The term "Record Tracing" was introduced in 1947, previously the plans were generally M series. A a large proportion of older "RTs" also contain an M number.
- Prior to 1976 the RTs were usually drawn to a "local" grid and were measured in chains. Over time, this changed to imperial (feet) and eventually to a common grid and metric.
- Typical research relating to a record tracing is shown on the following "Check list".
- RTs for all discontinued and abandoned coal mines have been scanned and are available as pdf, jpg or tiff documents.



Mine Record Tracings





Check List for Mine Record Tracings

- Seams
- Number of Sheets
- Scale
- Plan of Abandonment/Discontinuance
- Date of Abandonment/Discontinuance
- Notations
- Datelines
- Surveyors Signature
- Survey Information
- Drift/Shaft
- Connection to Boundary
- Name of Last Surveyor
- Notes



Additional Information

- Field Books
- Survey Plans
- •Miscellaneous Plans
- Baseline Plans



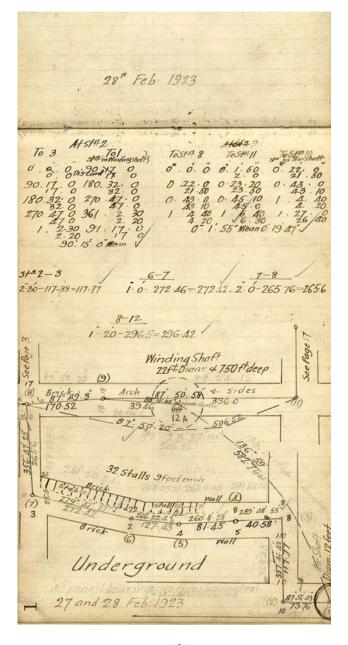
Field Books

- The mine surveyors field notes are an important part of the research. Prior to 1976, RTs may not contain traverse and level information nor connection to some cadastral (portion) boundary.
- MRB stores a number of surveyors field notes and also retains an index of colliery surveys and colliery baselines.
- Other potential sources of field notes are former owners, former employees, registered land surveyors, historical societies or museums.



Field Books

Richmond Main Colliery
FIELD NOTES OF SURVEYS
from the 2 Trebruary 1923 to the 16" July 1923
Transmitted to the Chief Mining Surveyor at Sydney with my letter dated 20.8.23 N=23/19 /ns=N=23/17 of 19.2.23
(Signature) & Thomas MS
21750






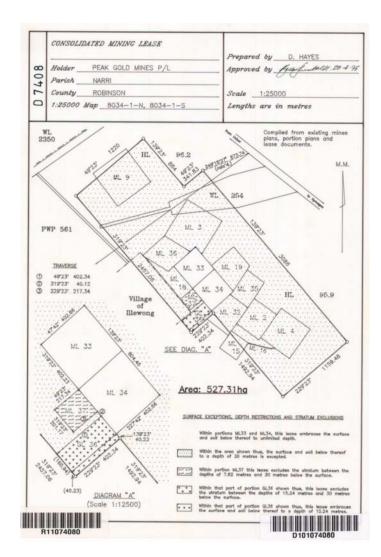
Survey plans

- MRB maintains an extensive range of plans related to surveys of mining leases dating back to the 1800's. Every survey undertaken for a mining lease under the mining legislation of NSW is catalogued in this system.
- Index registers are maintained for the plans with a catalogue system using the letters M, P, G, S, D and T. Mining Lease surveys for coal mining operations would normally be found in the M and P registers with some older surveys in the S system. The D register is primarily diagrams including Consolidated Coal Leases



Survey plans







Former Surveyors

- Information on former surveyors will be listed on the RTs.
- Further information can be obtained from the Mine Surveyors Register held at Mineral Resources-Mine Safety Performance-Competencies & Exams.
- If possible, former surveyors at the mines should be contacted and discussions held, regarding:
 - accuracy of plans and survey methods
 - surface surveys/marks
 - location of any survey field books or notes
 - colliery baseline marks or other surface marks that may be linked to underground workings
 - memory or any information on accuracy of workings and survey practices, particularly areas closest to the mine.



Surface and Survey Information

- Connection from surface to underground this information may possibly be on a RT or the Department of Mines may have conducted a series of surveys to provide a connection from portion boundaries via shafts, drifts or tunnels to underground survey marks (Miscellaneous Plans).
- Some of these marks may still be in existence or a connection can be compiled to an existing cadastral location (Portion corner) on the appropriate grid system.



Other Sources

- MRB
 - TASMAP for current leases, titles
 - DIGS for historical plans, leases, RTs
 - Check for mineral titles, metal, shale mines
 - Library Annual reports, Humble
- State Archives old files (see Gretley Retraining document).
- Council / State Libraries "Bent Backs" Newcastle Library, Mitchell Library.
- Historians / researchers / historical societies.
- Regional and / or Mining Museums Newcastle Museum, Lithgow State Mine Museum, Richmond Main – History of Greta Seam (Jack Delaney), Edgeworth David Museum (Kurri Kurri High School)
- Former surveyors, mine managers, proprietors, mine inspectors.



Compilation and Conversion

- Gather all available information from MRB and other avenues.
- Locate underground survey field notes or calculation books for the mine.
- Review to establish a survey from the entry to the face (closed wherever possible).
- Locate survey information from a portion boundary or other known mark to the mine entry.
- Compare portion information from this source, generally Parish Plans with current available cadastral (LPMA).
- Compile information for conversion to MGA.
- Convert information.
- Plot on mine plan.



Summary

- Research according to the Guide.
- Investigate all avenues not just MRB.
- The older Record Tracings cannot be relied on as a "stand alone" documents.
- Anecdotal evidence talk to last mine surveyor if possible.
- Produce detailed records and documentation, particularly records of interviews and discussions.
- Incorporate this information into relevant Research and Inrush Management documents with particular reference to the accuracy and standard of information obtained especially in relation to the advice of the last surveyor.



Summary

- An example of accuracy is :
 - Level 1

Most accurate – date lines around extremities, survey information, surveyor's signature, connection to portion boundary. Opportunity to speak with last surveyor.

- Level 2
 As for level 1, but last surveyor not available.
- Level 3
 Date lines, surveyor's signature, connection to portion boundary.



Appendix A

- Mine Plan Research Attendance Record
 - Check Sheet for Mine Plan Research Coal
 - Check Sheet for Mine Plan Research Metalliferous





CHECK SHEET FOR MINE PLAN RESEARCH ATTENDANCE RECORD COAL

Candidate Name:	
Mine/Company:	
Date:	
Mine Name/s:	
RT Number/s:	
Register for Collieries and Projects: History:	
Associated files:	
Colliery Card Index: Comments:	

District/Parish Working Maps: Check Outline of workings generally agrees with RT:	
Shown Reference Number:	
Parish Title Maps:	
Colliery Holding Plan Register:	
Mine Record Tracing:	
Seam/s:	
No of Sheets:	
Scale:	
Plan of Abandonment/Discontinuance:	
Date of Abandonment/Discontinuance:	
Notations:	
Datelines	
Surveyors Signature	

Colliery Workings, Holding and Title Maps:

Mine Mapping - Titles Section, 516 High Street Maitland NSW 2320 PO Box 344 Hunter Region Mail Centre NSW 2310 Email tasinfo@industry.nsw.gov.au Fax: 02 4931 6776 ABN 72 189 919 072 www.industry.nsw.gov.au

Survey Information	
Drift/Shaft	
Connection to Boundary:	
Name of Last Surveyor:	
Notes:	
Additional Information:	
Field Notes/Books:	
Survey Plans:	
Miscellaneous Plans	
Baseline Plan	
Signature of Attendee:	
Signature of Departmental Officer:	

Mine Mapping - Titles Section, 516 High Street Maitland NSW 2320 PO Box 344 Hunter Region Mail Centre NSW 2310 Email tasinfo@industry.nsw.gov.au Fax: 02 4931 6776 ABN 72 189 919 072 www.industry.nsw.gov.au



CHECK SHEET FOR MINE PLAN RESEARCH ATTENDANCE RECORD METALLIFEROUS

Candidate Name:	
Mine/Company:	
Date:	
Mine Name/s:	
MWP Number/s:	
County:	
Parish/s:	
Title Maps:	
Parish Title Maps:	

Registers:	
Associated files:	
Mine Working Plan:	
Levels:	
No of Sheets:	
Scale:	
Plan of Abandonment/Discontinuance:	
Date of Abandonment/Discontinuance:	
Notations:	
Additional Information:	
Field Notes/Books:	
Survey Plans:	
Miscellaneous Plans	
Baseline Plan	
Signature of Attendee:	
Signature of Departmental Officer:	

Mine Mapping - Titles Section, 516 High Street Maitland NSW 2320 PO Box 344 Hunter Region Mail Centre NSW 2310 Email tasinfo@industry.nsw.gov.au Fax: 02 4931 6776 ABN 72 189 919 072 www.industry.nsw.gov.au